



Ottawa Nav A Context Awareness Traveller Information App

Presented by:
Philippe Landry, P. Eng
Manager, Traffic Services
Public Works

ITS CANADA CONFERENCE
June 2014

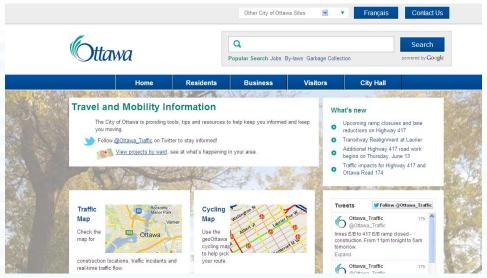


Today's Presentation

- Why Ottawa Nav
- Launch in Nov 2013
- New Features
- What's Next

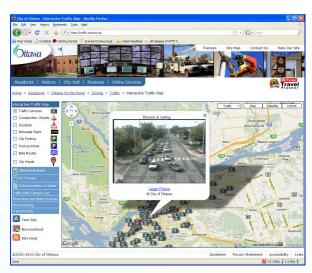


Existing Traveller Information



Travel and Mobility Information





Interactive Traffic Website



Roadside Variable Message signs



Ottawa Nav Application



- Relevant real-time traveller information
- "One-stop shop" platform for Traveller Information
- You get the right information at the right time
- Partnership between City of Ottawa, Ryerson University and Flybits






















CAMERA



Navigation



Around Me



City Zones

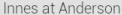


Favourites



Settings

Recent Events



Innes eastbound closed at Anderson due to a collision. Police are directing traffic. Duration is unknown. Avoid area and use other routes if possible.

Ramp - 417 to Nicholas

Ramp reduced to 1 lane from 417 westbound to Nicholas due to construction. Signage in place.

Robertson at Moodie

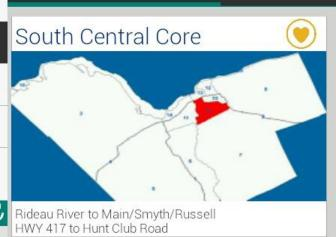
Robertson lane reductions at Moodie in both directions due to construction. Avoid area and use other routes if possible.

Moodie at Roberston

Moodie lane reductions at Roberston in both directions due to construction. Avoid area and use other routes if possible.

Ramp - March to 417

Ramp closed from March southbound to 417 westbound due to



EVENTS

ZONES

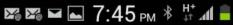




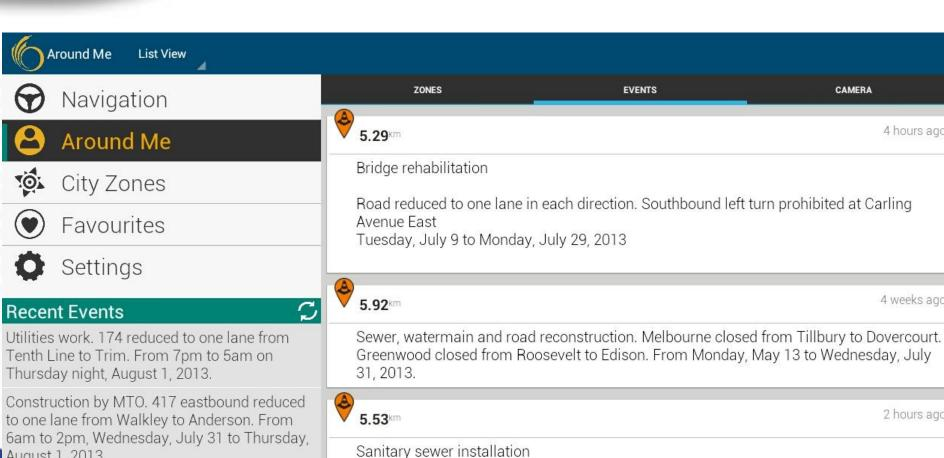












August 1, 2013. Road maintenance - pot hole repair Intermittent lane reductions, eastbound and westbound Wednesday, July 24 to Friday, August 2, 2013

Road rehabilitation

9:00am - 3:00pm




7.93km

Project - Rideau Street Renewal

Sunday, May 5 to Friday, August 9, 2013

Road closure in effect



CAMERA

4 hours ago

4 weeks ago

2 hours ago

3 hours ago











Around Me List View				
	ZONES	EVENTS	CAMERA	
Around Me	**Baseline & Greenbank**		1 minute ago	
City Zones	₹ 6.24 ^m		1 minute ago	
Favourites	"Baseline & Woodroffe"			
Settings	4.97 [™] "Bronson & Carling"		1 minute ago	
Recent Events	2.13 ^m		1 minute ago	
Utilities work. 174 reduced to one lane from Tenth Line to Trim. From 7pm to 5am on Thursday night, August 1, 2013.	"Bank & Walkley"			
Construction by MTO. 417 eastbound reduced to one lane from Walkley to Anderson. From 6am to 2pm, Wednesday, July 31 to Thursday, August 1, 2013.	"Blair & Innes"		1 minute ago	
	9.7 [™] "Montreal & St. Laurent"		1 minute ago	
Road maintenance - pot hole repair Intermittent lane reductions, eastbound and westbound Wednesday, July 24 to Friday, August 2, 2013	7.32 ^m "Belfast & St. Laurent"		1 minute ago	
9:00am - 3:00pm	27.56			





Road rehabilitation







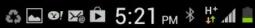
7.56













1 minute ago





Around Me

List View



Navigation



Around Me



City Zones



Favourites



Settings

Recent Events

Utilities work, 174 reduced to one lane from Tenth Line to Trim. From 7pm to 5am on Thursday night, August 1, 2013.

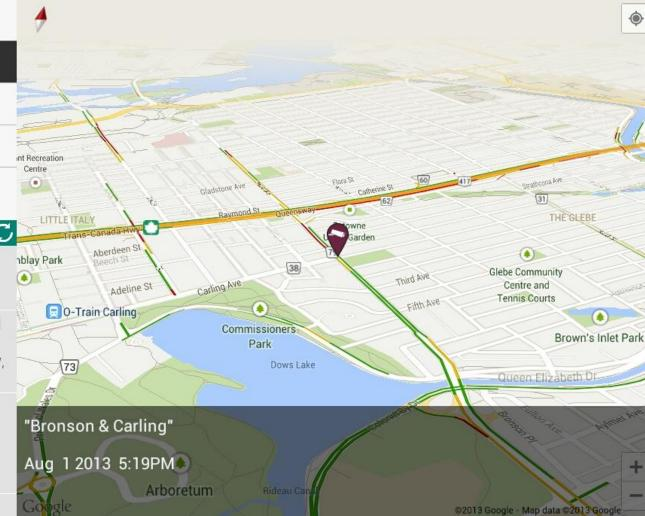
Construction by MTO. 417 eastbound reduced to one lane from Walkley to Anderson. From 6am to 2pm, Wednesday, July 31 to Thursday, August 1, 2013.

Road maintenance - pot hole repair Intermittent lane reductions, eastbound and westbound

Wednesday, July 24 to Friday, August 2, 2013

9:00am - 3:00pm

Road rehabilitation

















Around Me

List View



Navigation



Around Me



City Zones



Favourites



Settings

Recent Events



Utilities work, 174 reduced to one lane from Tenth Line to Trim. From 7pm to 5am on Thursday night, August 1, 2013.

Construction by MTO. 417 eastbound reduced to one lane from Walkley to Anderson. From 6am to 2pm, Wednesday, July 31 to Thursday, August 1, 2013.

Road maintenance - pot hole repair Intermittent lane reductions, eastbound and westbound

Wednesday, July 24 to Friday, August 2, 2013 9:00am - 3:00pm

Road rehabilitation

















Around Me

Map View



Navigation



Around Me



City Zones



Favourites



Settings

Recent Events

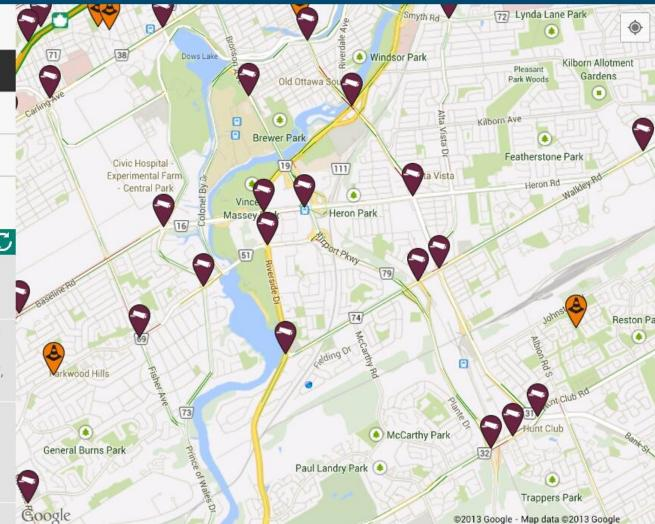


Construction by MTO. 417 eastbound reduced to one lane from Walkley to Anderson. From 6am to 2pm, Wednesday, July 31 to Thursday, August 1, 2013.

Road maintenance - pot hole repair Intermittent lane reductions, eastbound and westbound

Wednesday, July 24 to Friday, August 2, 2013 9:00am - 3:00pm

Road rehabilitation














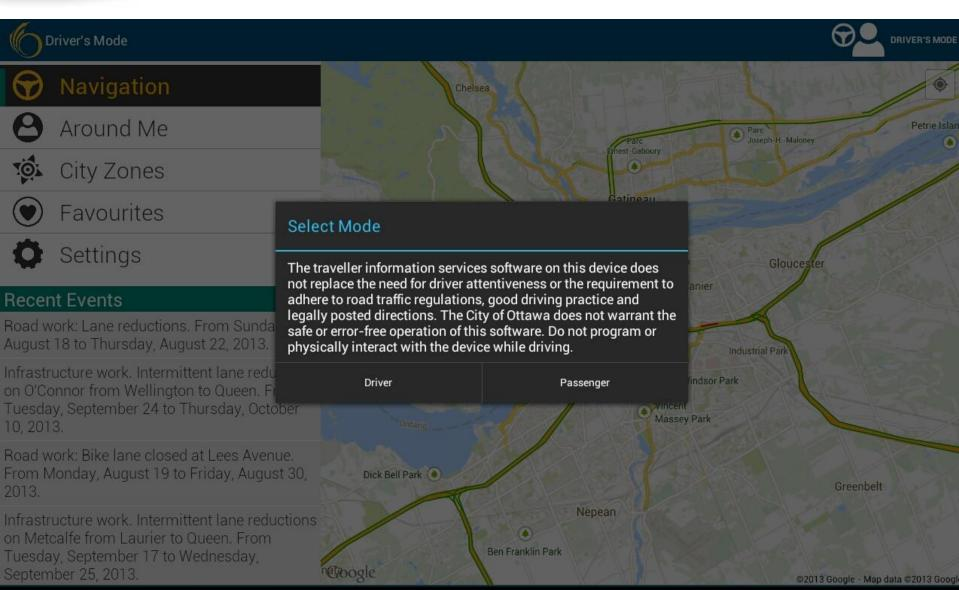
























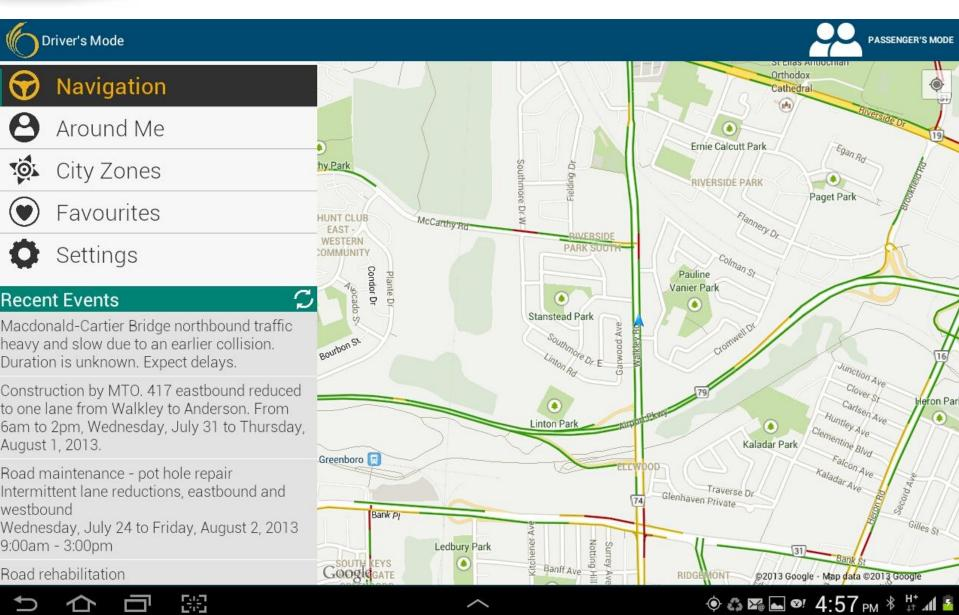




















Parliament Hill

PASSENGER'S MODE



Navigation



Around Me



City Zones

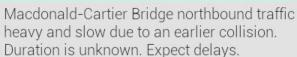


Favourites



Settings

Recent Events

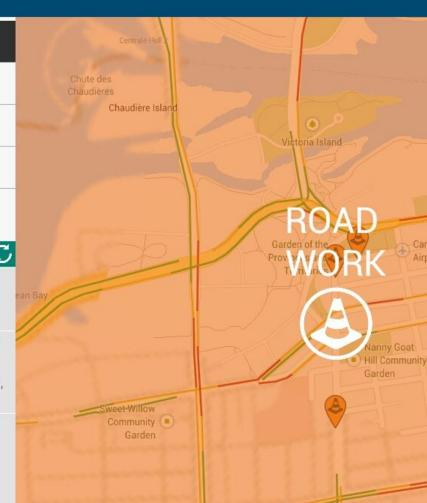


Construction by MTO. 417 eastbound reduced to one lane from Walkley to Anderson. From 6am to 2pm, Wednesday, July 31 to Thursday, August 1, 2013.

Road maintenance - pot hole repair Intermittent lane reductions, eastbound and westbound

Wednesday, July 24 to Friday, August 2, 2013 9:00am - 3:00pm

Road rehabilitation











-Google



Canadian



The Centretown

Community

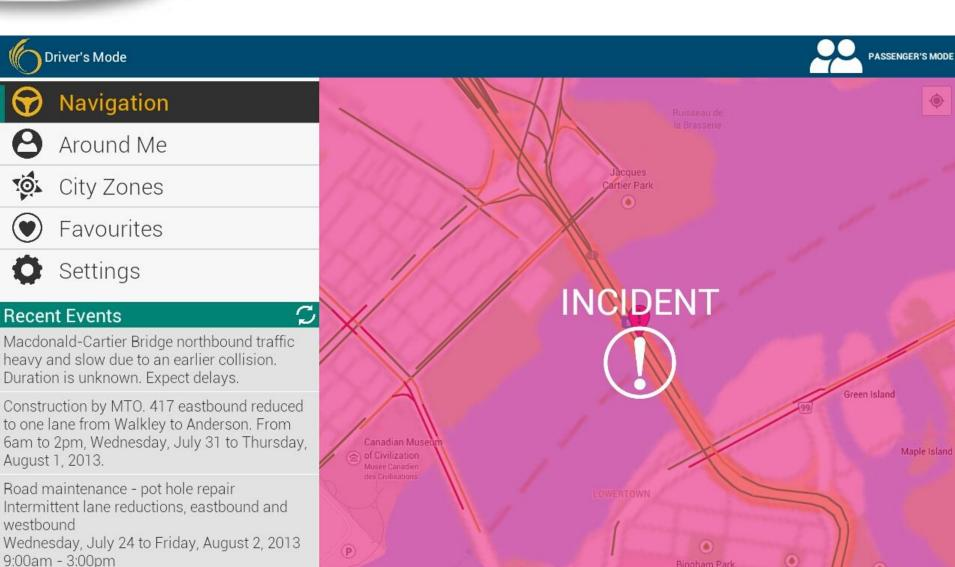
Garden Project



©2013 Google - Map data ©2013 Google







Nepean Point





Road rehabilitation









Bingham Park





©2013 Google - Map dats 52013 Google









Driver's Mode



PASSENGER'S MODE



Navigation



Around Me



City Zones



Favourites



Settings

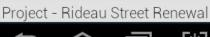
Recent Events

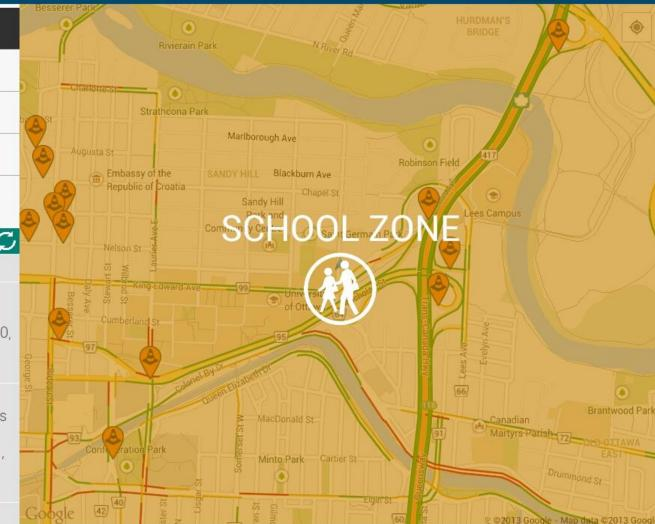



Queen Street Watermain Replacement Street reduced to one lane in each direction Monday, August 12, 13 to Friday, December 20,

Queen Street Watermain Replacement Road closed. Signed detour to direct motorists around the closure

Monday, August 12, 13 to Friday, November 1,





















PASSENGER'S MODE



Navigation



Around Me



City Zones



Favourites



Settings

Recent Events

Macdonald-Cartier Bridge northbound traffic heavy and slow due to an earlier collision. Duration is unknown. Expect delays.

Construction by MTO. 417 eastbound reduced to one lane from Walkley to Anderson. From 6am to 2pm, Wednesday, July 31 to Thursday, August 1, 2013.

Road maintenance - pot hole repair Intermittent lane reductions, eastbound and westbound

Wednesday, July 24 to Friday, August 2, 2013 9:00am - 3:00pm

Road rehabilitation











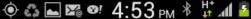






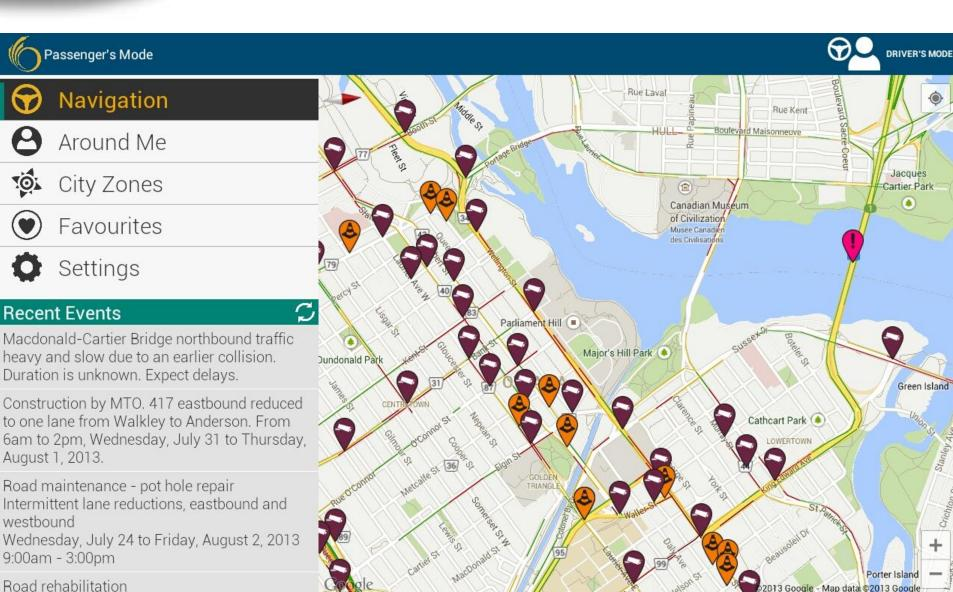






















2013 Google - Map data ©2013 Google









Rue Kent

DRIVER'S MODE

Jacques

Cartier Park



Navigation



Around Me



City Zones



Favourites



Settings

Recent Events

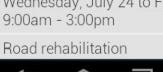
Macdonald-Cartier Bridge northb heavy and slow due to an earlier Duration is unknown. Expect dela


Construction by MTO. 417 eastb to one lane from Walkley to Ande 6am to 2pm, Wednesday, July 3 August 1, 2013.

Road maintenance - pot hole rep

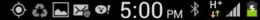
Intermittent lane reductions, eastbound and westbound

Wednesday, July 24 to Friday, August 2, 2013









Rue Laval





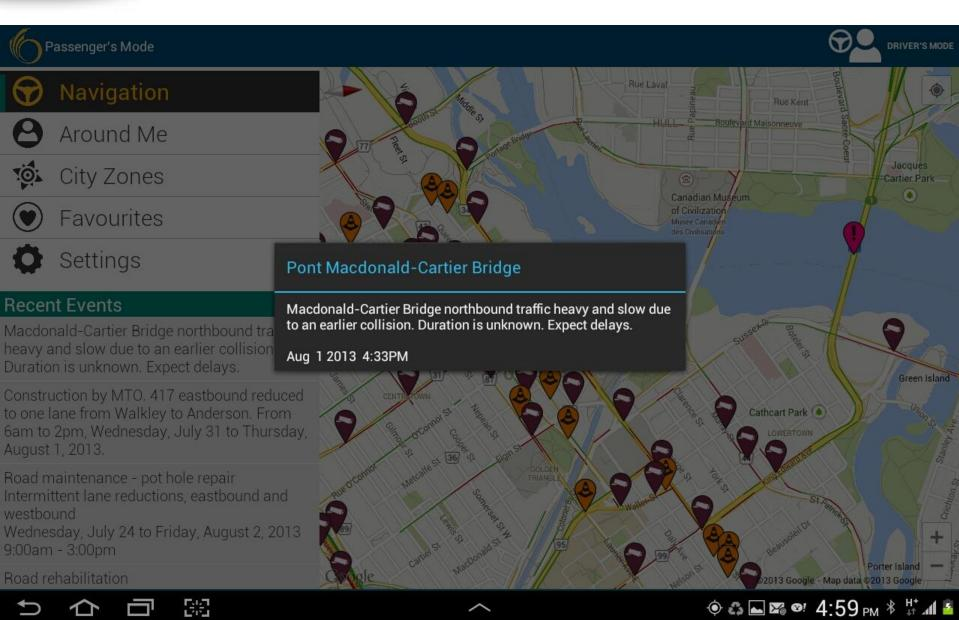
2013 Google - Map data ©2013 Google



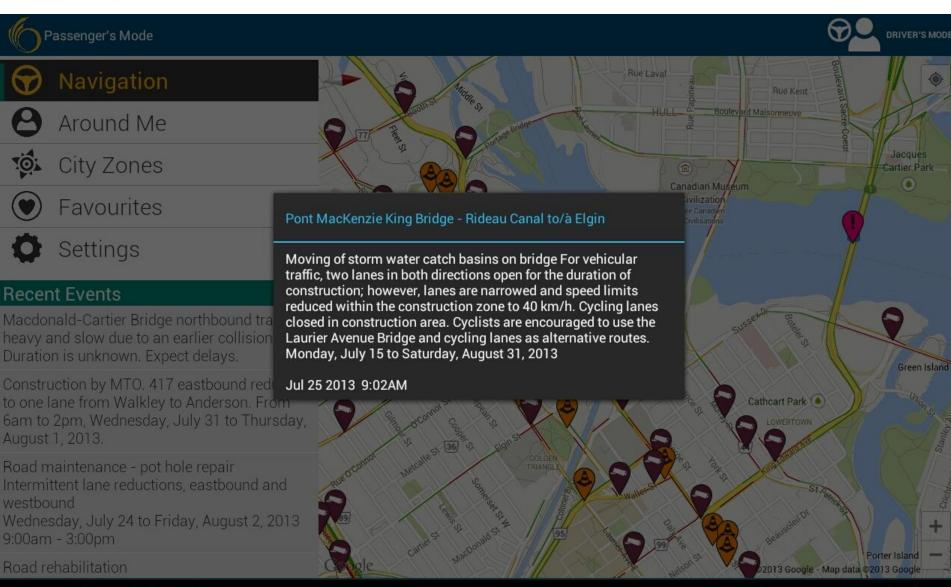


Green Island















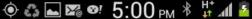


















North Central Core

ADD FAVOURITES



Navigation



Around Me



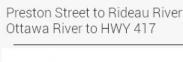
City Zones



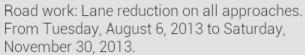
Favourites



Settings



Recent Events



Construction by PWGSC. Chaudières Bridge closed. From 7am Saturday, August 24 to 6pm Sunday, August 25, 2013. Work may be rescheduled.

Construction by MTO. 417 eastbound reduced to one lane just east of Walkley from 5:30am to 2:00pm on Wednesday, August 21, 2013. Work may be rescheduled.

417 widening for LRT. 174 westbound to 417 eastbound ramp closed. Follow signed detour.



C Transpo OC Mobile



OttawaRideMatch



PaybyPhone



Mobile crane setup. Bronson closed from Sparks to



Bridge deck replacement project by PWGSC Bridge





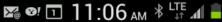




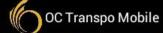




North Central Core







C Transpo

OC Transpo Mobile

Travel Planner	>
Text 560560 - Arrivals	>
Live Updates	>
Rews	>
Stop Schedules	>
Transitway Stations	>
Route Schedules	>
\$ Fares - including PRESTO	>)
Contact Us	>
Register For Alerts	>
Route Schedules Stop Times Timetables	

Mobi Home | Français | Terms of Use | Policy | Full Site © OC Transpo 2013





















CAMÉRAS



Navigation



Autour de moi



Zones municipales



Favoris



Paramètres

Evénements récents



Eagleson à Abbey Hill

Eagleson direction nord fermé à Abbey Hill en raison d'une collision. Police dirige la circulation. Durée est inconnue. Éviter secteur et utiliser autres routes si possible.

Bretelle - 417 à Nicholas

Bretelle réduite à 1 voie de 417 direction ouest à Nicholas en raison de construction. Signalisation en place.

Robertson à Moodie

Robertson réductions de voies à Moodie dans les deux directions en raison de construction. Éviter secteur et utiliser autres routes si possible.

Moodie à Roberston

Moodie réductions de voies à Roberston dans les deux directions en raison de construction. Éviter secteur et utiliser autres routes si possible.

Bretelle - March à 417

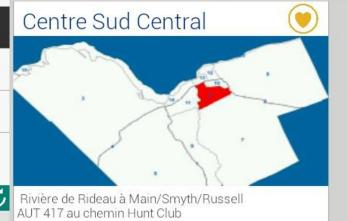












ÉVENEMENTS

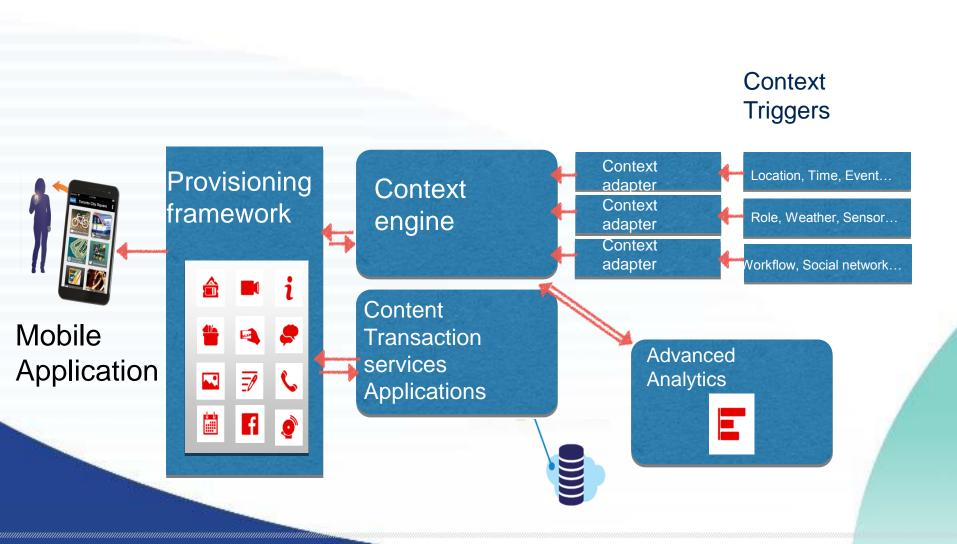
ZÔNES







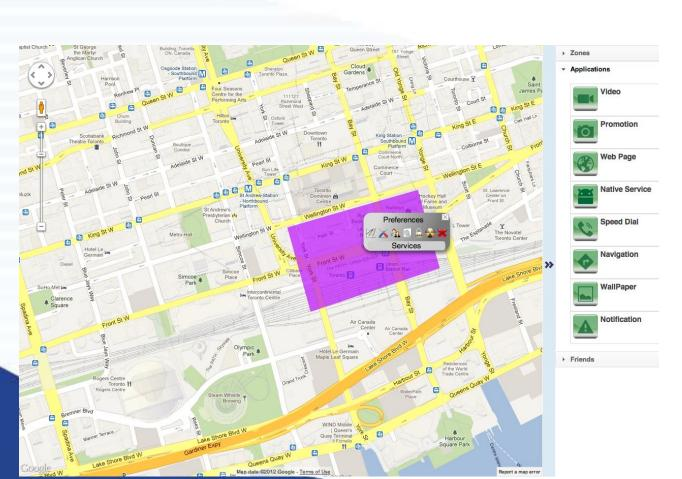
How Flybits works





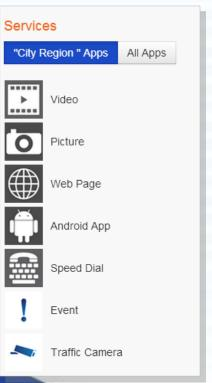


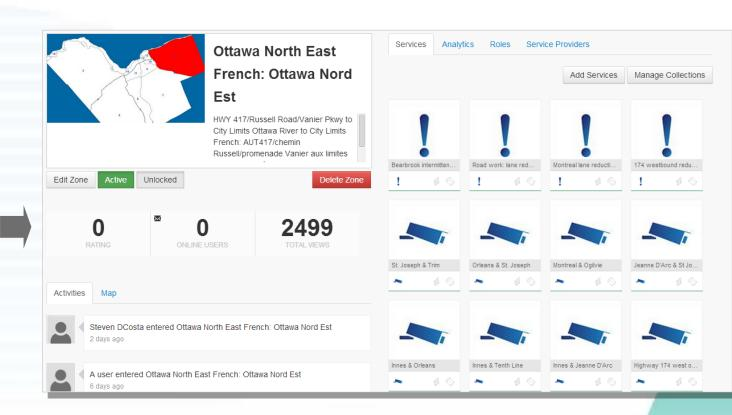
The Traffic Management Console: Zone-Based Service Provisioning



- ✓ Send notifications
- ✓ Add videos
- ✓ Add indoor navigation
- Add speed dial numbers
- ✓ Launch mobile applications
- ✓ Add new website services



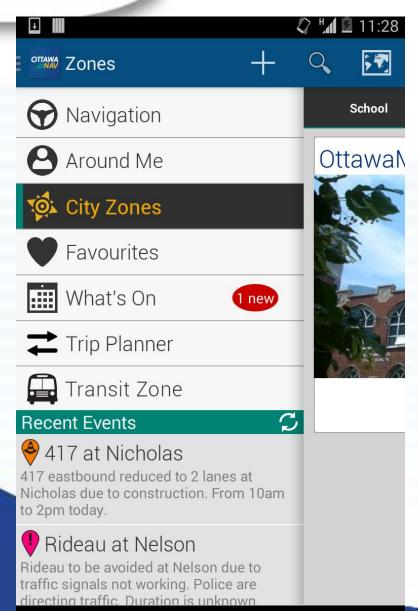


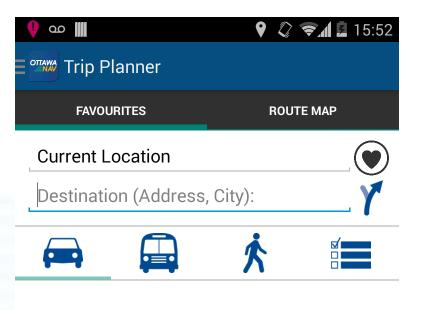




What is Next and New Features !!!



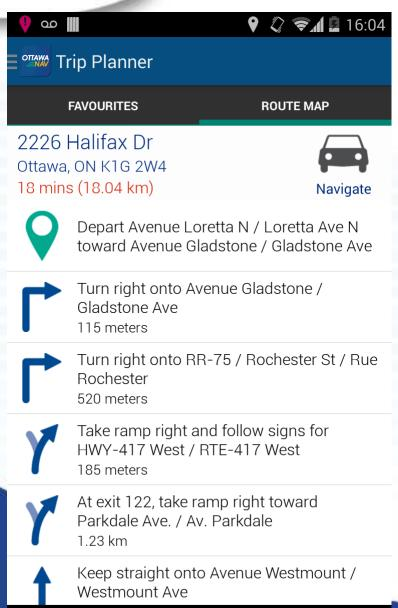


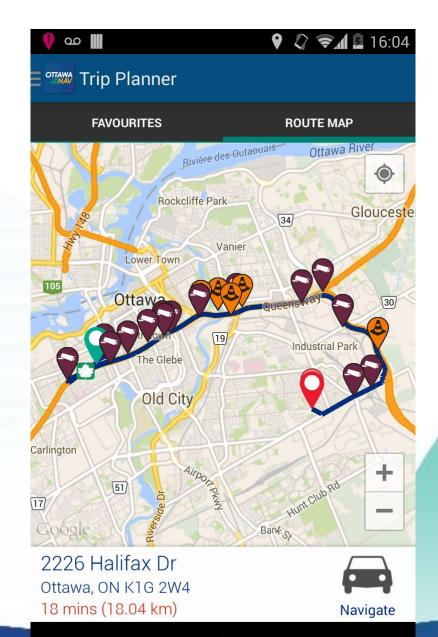




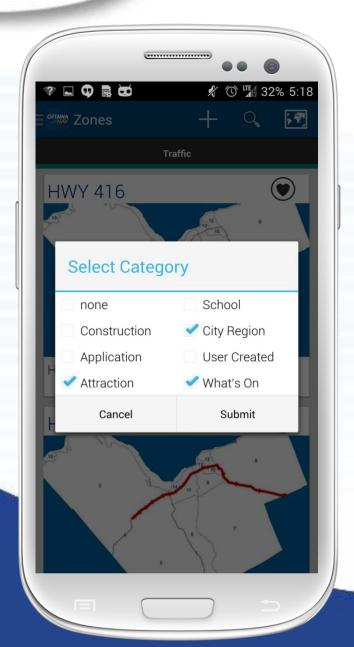
Please enter your origin and destination to get trip information























Amber Alert!

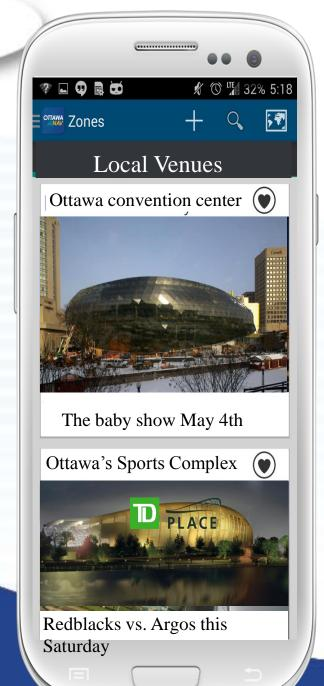
We are looking for a lost child in your area



If you have seen this child please click here
If you need help please click here















Ottawa Nav Video





Questions?